STATE OF CALIFORNIA GAVIN NEWSOM, Governor

PUBLIC UTILITIES COMMISSION

505 VAN NESS AVENUE SAN FRANCISCO, CA 94102-3298

May 8, 2020



Ronald K. Moore Senior Regulatory Analyst Golden State Water Company 630 East Foothill Blvd. San Dimas, CA 91773

Dear Mr. Moore,

The Commission has approved Golden State Water Company's Advice Letter No. 1811, filed on February 27, 2020, regarding authorization to Update Nipomo, Tanglewood and Simi Valley Service Area Maps for Region 1 – Santa Maria & Simi Valley.

Enclosed are copies of the following revised tariff sheets for the utility's files:

P.U.C. Sheet No.	Title of Sheet
Sheet No.	Title of Sheet
8637-W	Santa Maria Service Area - Nipomo System Map
8638-W	Santa Maria Service Area - Tanglewood System Map
8639-W	Simi Valley System Map
8640-W	Table of Contents, Page 1 of 4

Please contact Jeremy Ho at 415-703-1905, if you have any questions.

Thank you,

/s/ROBIN BRYANT

Robin Bryant Water & Sewer Advisory Branch Water Division

Enclosures

CALIFORNIA PUBLIC UTILITIES COMMISSION DIVISION OF WATER AND AUDITS

Advice Letter Cover Sheet

Date Mailed to Service List: 2/27/2020

Protest Deadline (20th Day): 3/18/2020

Utility Name: GOLDEN STATE WATER COMPANY

District: VALLEY

CPUC Utility #: 133 W

REGION 1 - SANTA MARIA & SIMI

Advice Letter #:	1811-W		Review Deadlin	e (30th Day):	3/28/2020
Tier	⊠1 □2	□3 □ Compliance	Requested Eff	ective Date:	2/27/2020
Authorization Description:		oomo, Tanglewood a ice Area Maps		Rate Impact:	\$0 0%
The protest or response dealist. Please see the "Respons			s from the date that this advice letter for more information.	etter was maile	ed to the service
Utility Contact	: Gladys Es	strada	Utility Contact:	Jon Pierotti	
Phone	: (909) 394-	3600 x 527	Phone:	(909) 394-36	00 x 656
Email	: grosendo	@gswater.com	Email:	Jon.Pierotti@	gswater.com
DWA Contact: Phone: Email:	(415) 703-1				
		DWA U	SE ONLY		
<u>DATE</u>	<u>STAFF</u>		COMI	<u>MENTS</u>	
[] APPROVED		[]WI	THDRAWN	[]]	REJECTED
Signature:		C	omments:		
Date:			-		



February 27, 2020

Advice Letter No. 1811-W

(U 133 W)

TO THE PUBLIC UTILITIES COMMISSION OF THE STATE OF CALIFORNIA

Golden State Water Company (GSWC) hereby transmits the following tariff sheets applicable to its Santa Maria and Simi Valley Customer Service Areas (CSA):

CPUC Sheet No Revised No. 8637-W	<u>Title of Sheet</u> Santa Maria Service Area Nipomo System Map	Canceling CPUC Sheet No. Revised No. 5259-W
Revised No. 8638-W	Santa Maria Service Area Tanglewood System Map	Revised No. 7429-W
Revised No. 8639-W	Simi Valley System Map	Revised No. 8190-W
Revised No. 8640-W	Table of Contents Page 1 of 4	Revised No. 8636-W

Purpose

The purpose of this filing is to update the Tanglewood, Nipomo and Simi Valley system area maps to bring into conformance with the actual territory served by GSWC.

Request

GSWC is requesting to update its current Tanglewood and Nipomo system maps in the Santa Maria CSA and the Simi Valley system map on file with the California Public Utilities Commission's Water Division to reflect the actual areas served. The maps were last updated in March 2016, May 2008 and August 2018, respectively.

The Nipomo system map was last updated May 2008. GSWC completed its GIS conversion process for the Nipomo system map, which allowed for the double-checking of parcels around the service area boundaries. The update to the map reflects the actual area served. In addition, the layout of the map has been updated to show the boundaries of the current service area, and the location of the service area in relation to nearby highways.

The Tanglewood and Simi Valley system maps updates include parcels that were not in alignment with the boundaries of the service areas in the previous map filings.

The filing of these maps will not increase any rate or charge, cause the withdrawal of service nor conflict with other schedules or rules.

Tier Designation

This advice letter is submitted with a Tier 1 designation. GSWC is requesting that this filing become effective on February 27, 2020.

Response or Protest

Anyone may submit a response or protest for this AL. When submitting a response or protest, please include the utility name and advice letter number in the subject line.

A **response** supports the filing and may contain information that proves useful to the Commission in evaluating the Advice Letter (AL). A **protest** objects to the AL in whole or in part and must set forth the specific grounds on which it is based. These grounds are:

- 1. The utility did not properly serve or give notice of the AL;
- 2. The relief requested in the AL would violate statute or Commission order, or is not authorized by statute or Commission order on which the utility relies;
- 3. The analysis, calculations, or data in the AL contain material error or omissions;
- 4. The relief requested in the AL is pending before the Commission in a formal proceeding; or
- 5. The relief requested in the AL requires consideration in a formal hearing, or is otherwise inappropriate for the AL process; or
- 6. The relief requested in the AL is unjust, unreasonable, or discriminatory, provided that such a protest may not be made where it would require re-litigating a prior order of the Commission.

A protest may not rely on policy objections to an AL where the relief requested in the AL follows rules or directions established by statute or Commission order applicable to the utility. A protest shall provide citations or proofs where available to allow staff to properly consider the protest.

DWA must receive a response or protest via email (<u>or</u> postal mail) within 20 days of the date the AL is filed. When submitting a response or protest, **please include the utility name and advice letter number in the subject line.**

The addresses for submitting a response or protest are:

Email Address:

Mailing Address:

Water.Division@cpuc.ca.gov

CA Public Utilities Commission Division of Water and Audits 505 Van Ness Avenue San Francisco, CA 94102 On the same day the response or protest is submitted to DWA, the respondent or protestant shall send a copy of the protest to Golden State Water Company at:

Email Address:

regulatoryaffairs@gswater.com

Mailing Address:

Golden State Water Company Attn: Gladys Estrada 630 East Foothill Blvd. San Dimas, CA 91773

Cities and counties that need Board of Supervisors or Board of Commissioners approval to protest should inform DWA, within the 20 day protest period, so that a late filed protest can be entertained. The informing document should include an estimate of the date the proposed protest might be voted on.

Replies

The utility shall reply to each protest and may reply to any response. Any reply must be received by DWA within five business days after the end of the protest period, and shall be served on the same day on each person who filed the protest or response to the AL.

The actions requested in this advice letter are not now the subject of any formal filings with the California Public Utilities Commission, including a formal complaint, nor action in any court of law.

Cities and counties that need Board of Supervisors or Board of Commissioners approval to protest should inform the Water Division, within the 20 day protest period, so that a late filed protest can be entertained. The informing document should include an estimate of the date the proposed protest might be voted on.

No individuals or utilities have requested notification of filing of tariffs. Distribution of this advice letter is being made to the attached service list in accordance with General Order No. 96-B.

Sincerely,

<u>/s/ Gladys Estrada</u> Gladys Estrada Regulatory Analyst

c: Jim Boothe, CPUC - Division of Water and Audits Patricia Ma, CPUC- Water Branch, ORA Richard Smith, CPUC- Water Branch, ORA

(To be inserted by Utility)

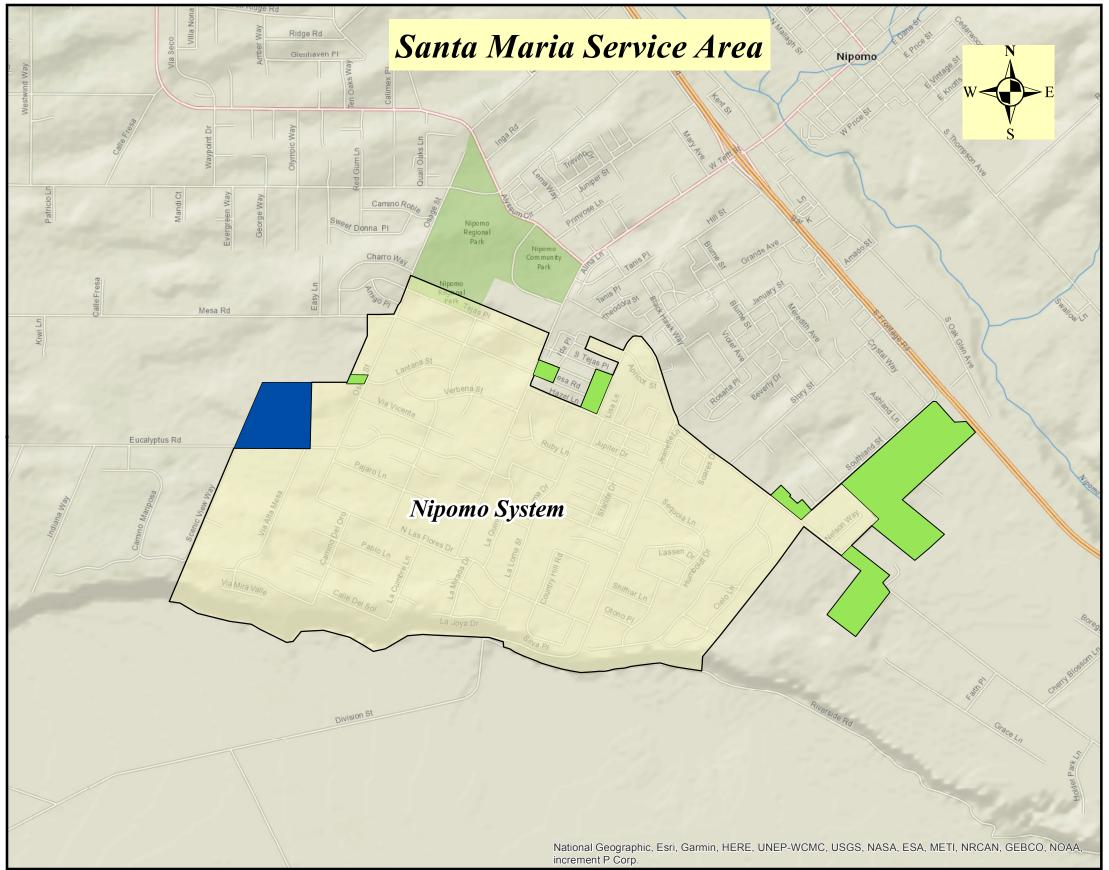
Advice Letter No. -

Decision No._

1811-W

Cancelling Revised Cal. P.U.C. Sheet No.

5259-W





Water Company A Subsidiary of American States Water Company

Nipomo System

California Vicinity Map

"This map is only an approximate graphical representation of the service area. The underlying referenced GIS shape file shall be considered by the CPUC or any other

Filing of this Map

Indicates Existing Service Area

Indicates Service Area Being Removed by the Filing of this Map

Indicates Service Area Added by the

Golden State

public body as the final or conclusive determination or establishment of the dedicated area of service,

SHOWING TERRITORY WITHIN WHICH DULY ESTABLISHED AND REGULARLY FILLED TARIFF SCHEDULES APPLICABLE TO WATER SERVICE

ARE IN EFFECT

or any portion thereof."

(To be inserted by Cal P.U.C.)

Date Filed: ____ Effective: Resolution No.

ISSUED BY R.J. SPROWLS PRESIDENT

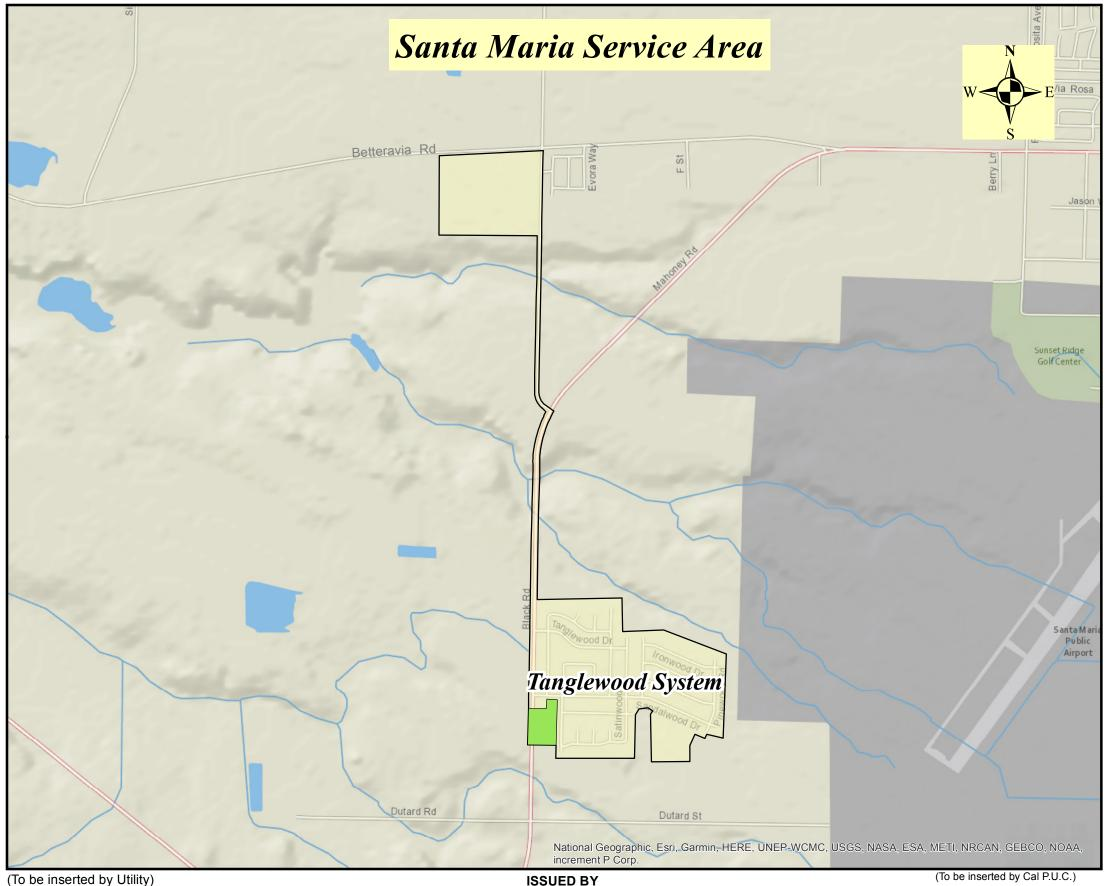
1811-W

Advice Letter No.

Decision No.

Cancelling Revised Cal. P.U.C. Sheet No.

8638-W 7429-W



ISSUED BY R.J. SPROWLS PRESIDENT (To be inserted by Cal P.U.C.)

Date Filed: __
Effective: _
Resolution No.___



SHOWING TERRITORY WITHIN WHICH DULY ESTABLISHED AND REGULARLY FILLED TARIFF SCHEDULES APPLICABLE TO WATER SERVICE ARE IN EFFECT

"This map is only an approximate graphical representation of the service area. The underlying referenced GIS shape file shall be considered by the CPUC or any other public body as the final or conclusive determination or establishment of the dedicated area of service, or any portion thereof."

Indicates Existing Service Area
Indicates Service Area Added by the Filing of this Map

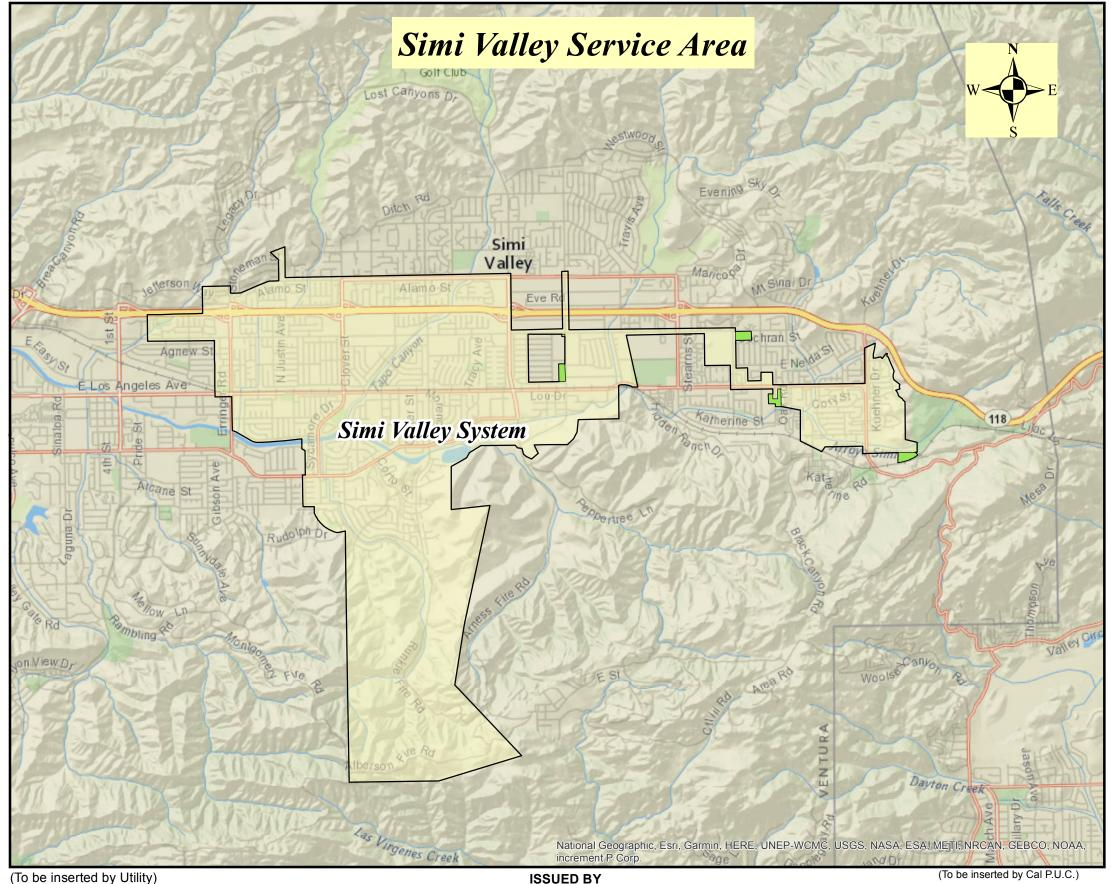


1811-W

Advice Letter No.

Decision No.

8190-W



ISSUED BY R.J. SPROWLS **PRESIDENT**

(To be inserted by Cal P.U.C.)

Date Filed: Effective: Resolution No.



SHOWING TERRITORY WITHIN WHICH DULY ESTABLISHED AND REGULARLY FILLED TARIFF SCHEDULES APPLICABLE TO WATER SERVICE ARE IN EFFECT

"This map is only an approximate graphical representation of the service area. The underlying referenced GIS shape file shall be considered by the CPUC or any other public body as the final or conclusive determination or establishment of the dedicated area of service, or any portion thereof."

Indicates Existing Service Area
Indicates Service Area Added by the Filing of this Map



GOLDEN STATE WATER COMPANY (U 133 W)

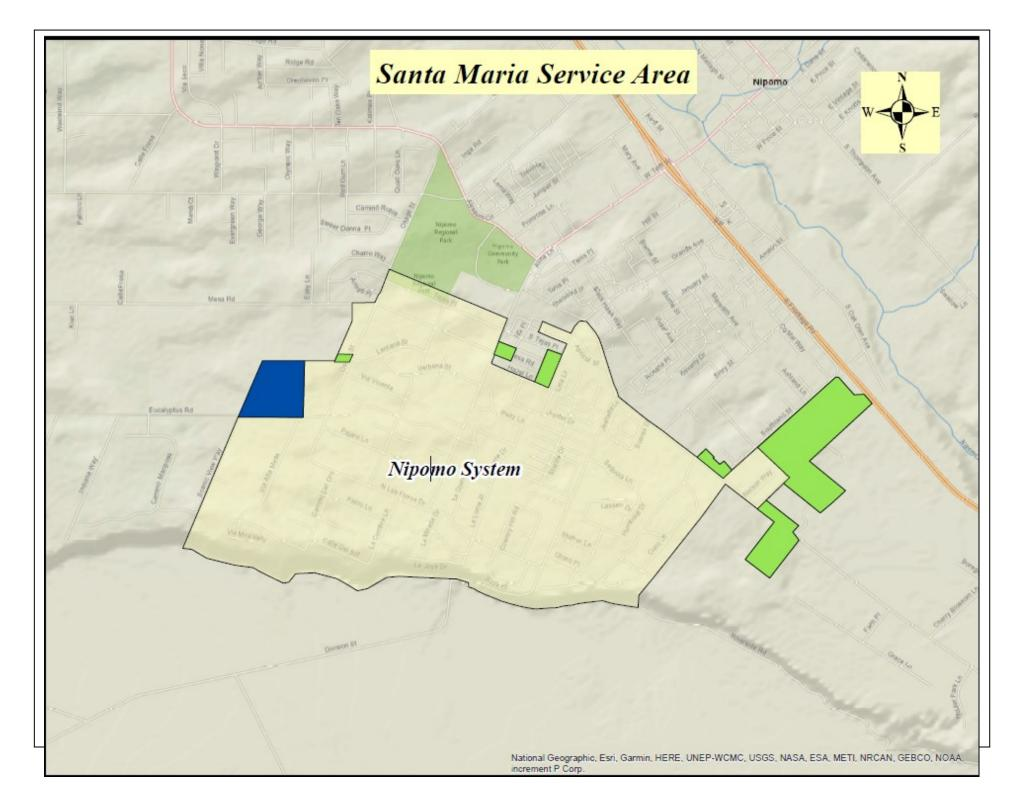
630 E. FOOTHILL BLVD. – P.O. BOX 9016 SAN DIMAS, CALIFORNIA 91773-9016 Revised Cal. P.U.C. Sheet No. 8640-W Cancelling Revised Cal. P.U.C. Sheet No. 8636-W

Resolution No.

Page 1

Table of Contents

The following tariff sheets contain all effective rates an	d rules affecting rates and service of the utility	, together with information relating thereto:	
Subject Matter of Sheet Title Page		<u>Sheet No.</u> 4905-W	
Table of Contents		8640-W, 8621-W, 8635-W, 8613-W	(T)
Preliminary Statements: 8370-W, 7005-W, 3140-W, 3141 6479-W, 7075-W, 7076-W, 5607-W, 5848-W, 5937-W, 610 7368-W, 7441-W, 7442-W, 7451-W, 7481-W, 7728-W, 773 8366-W, 8367-W, 8418-W, 8419-W, 8494-W, 8495-W	01-W, 6103-W, 6123-W, 6225-W, 6475-W, 6559-	-W, 6652-W, 6858-W, 7129-W, 6938-W,	
Tariff Area Maps:			
Arden - Cordova			
Arden		6837-W	
Cordova		6838-W	
Barstow		5560-W	
Bay Calipatria-Niland		8189-W	
Clearlake		6846-W 6839-W	
Claremont		8487-W	
Desert		0107 77	
Morongo Valley		8223-W, 6427-W	
Apple Valley North		5802-W	
Apple Valley South		8221-W	
Desert View		8222-W	
Lucerne Valley		5805-W	
Los Osos			
Edna Road		8198-W	
Los Osos		5253-W	
Metropolitan		2000 717	
Artesia		8292-W	
Norwalk		7732-W	
Bell-Bell Gardens		6675-W	
Florence-Graham		8294-W 8295-W	
Hollydale Culver City		8293-W 8293-W	
Southwest		8196-W	
Willowbrook		6842-W	
Orange County			
Bolsa Chica		4381-W	
Cowan Heights		8251-W	
Cypress-Los Alamitos-Stanton		8252-W	
Placentia-Yorba Linda		6844-W	
San Dimas		8226-W	
San Gabriel Valley			
South Arcadia		8004-W	
South San Gabriel		8005-W	
Santa Maria			
Cypress Ridge		8254-W	
Lake Marie		5705-W	
Orcutt		5558-W	
Sisquoc		5257-W	
Tanglewood		8638-W	(C)
Nipomo		8637-W	(C)
Simi Valley		8639-W	(C)
Wrightwood		6428-W	
	(Continued)		
To be inserted by utility)	Issued By	(To be inserted	by P.U.C.
• • • • • • • • • • • • • • • • • • • •		·	. , = . 2
Advice Letter No. 1811-W	R. J. Sprowls	Date Filed	
Decision No	President	Effective	



(To be inserted by Utility)

Advice Letter No.
Decision No.

Issued By

R. J. Sprowls

President

Date Filed February 27, 2020
Effective February 27, 2020
Resolution No.

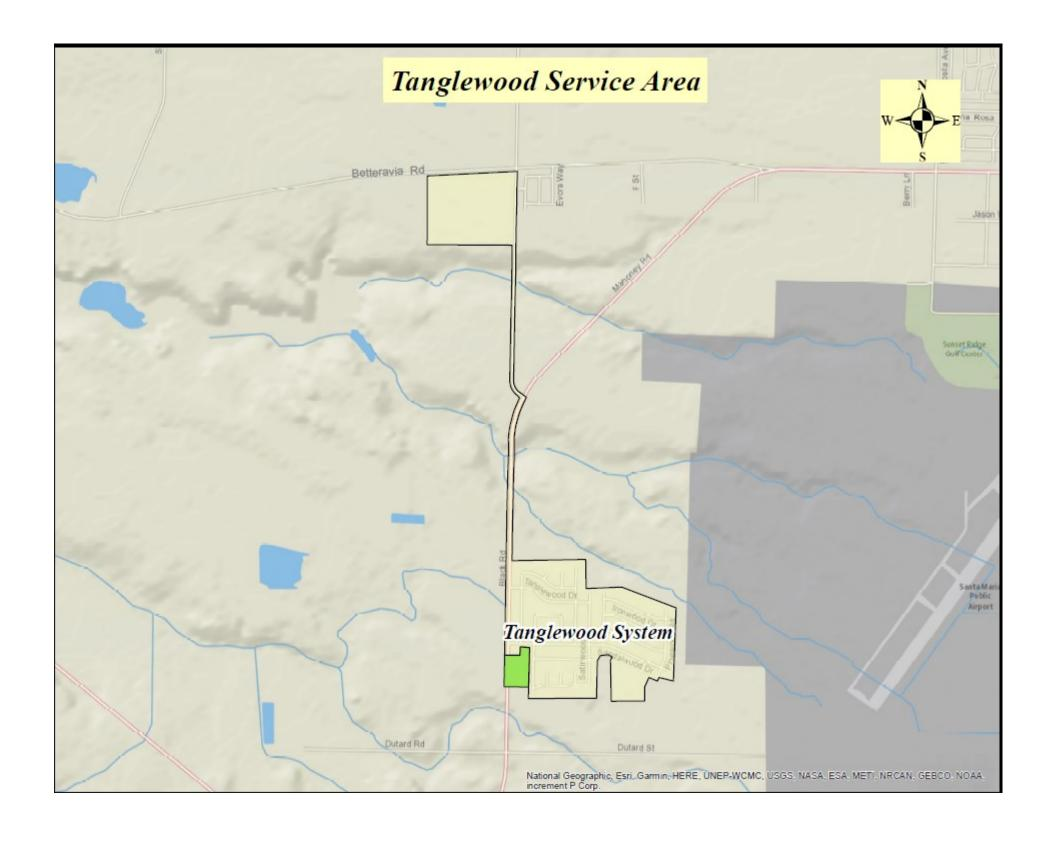
SHOWING TERRITORY WITHIN WHICH DULY ESTABLISHED AND REGULARLY FILLED TARIFF SCHEDULES APPLICABLE TO WATER SERVICE ARE IN EFFECT

"This map is only an approximate graphical representation of the service area. The underlying referenced GIS shape file shall be considered by the CPUC or any other public body as the final or conclusive determination or establishment of the dedicated area of service, or any portion thereof."

Indicates Existing Service Area

Indicates Service Area Added by the Filing of this Map

Indicates Service Area Being Removed by the Filing of this Map





SHOWING TERRITORY WITHIN WHICH DULY ESTABLISHED AND REGULARLY FILLED TARIFF SCHEDULES APPLICABLE TO WATER SERVICE ARE IN EFFECT

"This map is only an approximate graphical representation of the service area. The underlying referenced GIS shape file shall be considered by the CPUC or any other public body as the final or conclusive determination or establishment of the dedicated area of service, or any portion thereof."

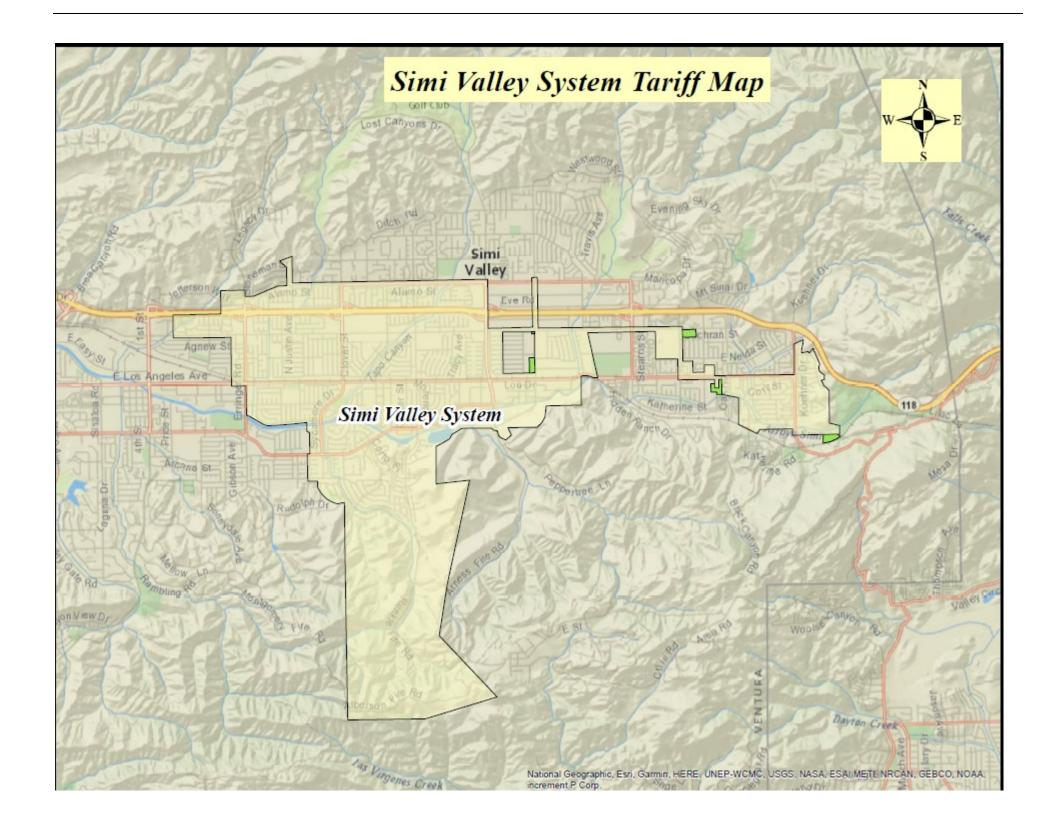


Indicates Existing Service Area



Indicates Service Area Added by the Filing of this Map







SHOWING TERRITORY WITHIN WHICH DULY ESTABLISHED AND REGULARLY FILLED TARIFF SCHEDULES APPLICABLE TO WATER SERVICE ARE IN EFFECT

"This map is only an approximate graphical representation of the service area. The underlying referenced GIS shape file shall be considered by the CPUC or any other public body as the final or conclusive determination or establishment of the dedicated area of service, or any portion thereof."



Indicates Existing Service Area



Indicates Service Area Added by the Filing of this Map



Decision No.

630 E. FOOTHILL BLVD. – P.O. BOX 9016 SAN DIMAS, CALIFORNIA 91773-9016 Revised Cal. P.U.C. Sheet No. 8640-W Cancelling Revised Cal. P.U.C. Sheet No. 8636-W

Page 1

Table of Contents

	Tuble of Contents	
The following tariff sheets contain all effective rates and rules affe	cting rates and service of the utility, together with information relating thereto:	
Subject Matter of Sheet	Sheet No.	
Title Page	4905-W	
Table of Contents	8640-W, 8621-W, 8635-W, 8613-W	(T)
6479-W, 7075-W, 7076-W, 5607-W, 5848-W, 5937-W, 6101-W, 6103-	V, 6940-W, 5096-W*, 5097-W*, 5102-W, 5223-W, 5322-W, 6477-W, 6478-W, W, 6123-W, 6225-W, 6475-W, 6559-W, 6652-W, 6858-W, 7129-W, 6938-W, W, 7748-W, 7749-W, 7750-W, 7756-W, 7994-W, 8007-W, 8246-W, 8365-W,	
Tariff Area Maps:		
Arden - Cordova		
Arden	6837-W	
Cordova	6838-W	
Barstow	5560-W	
Bay Calipatria-Niland	8189-W 6846-W	
Clearlake	6839-W	
Claremont	8487-W	
Desert		
Morongo Valley	8223-W, 6427-W	
Apple Valley North	5802-W	
Apple Valley South	8221-W	
Desert View	8222-W	
Lucerne Valley Los Osos	5805-W	
Edna Road	8198-W	
Los Osos	5253-W	
Metropolitan	5255 TT	
Artesia	8292-W	
Norwalk	7732-W	
Bell-Bell Gardens	6675-W	
Florence-Graham	8294-W	
Hollydale	8295-W	
Culver City	8293-W	
Southwest Willowbrook	8196-W 6842-W	
	00±2-vv	
Orange County	4001 TAI	
Bolsa Chica Cowan Heights	4381-W 8251-W	
Cypress-Los Alamitos-Stanton	8252-W	
Placentia-Yorba Linda	6844-W	
Compliance	0227 141	
San Dimas	8226-W	
San Gabriel Valley	00-1	
South Arcadia	8004-W	
South San Gabriel Santa Maria	8005-W	
Cypress Ridge	8254-W	
Lake Marie	5705-W	
Orcutt	5558-W	
Sisquoc	5257-W	
Tanglewood	8638-W	(C)
Nipomo	8637-W	(C)
Simi Valley	8639-W	(C)
Wrightwood	6428-W	
	(Continued)	
(To be inserted by utility)	Issued By (To be inserted by	P.U.C

(To be inserted by utility)Issued By(To be inserted by P.U.C.)Advice Letter No.1811-WR. J. SprowlsDate FiledFebruary 27, 2020Decision No.PresidentEffectiveFebruary 27, 2020Resolution No.Resolution No.

GOLDEN STATE WATER COMPANY

SERVICE LIST

SANTA MARIA DISTRICT

City of Santa Maria 2065 East Main Street Santa Maria, CA 93454 Imlong@ci.santa-maria.ca.us

County Counsel 105 East Anapamu Street, Rm. 201 Santa Barbara, CA 93101

County Counsel County of San Luis Obispo County Government Center, #D-320 San Luis Obispo, CA 93408

City Clerk & City Attorney City of Guadalupe 918 Obispo Street Guadalupe, CA 93434

Santa Barbara LAFCO 105 E. Anapamu Room 406 Santa Barbara, CA 93101 lafco@sblafco.org

County Government Center 1050 Monterey Street – Room 207 San Luis Obispo, CA 93408

Thomas J. MacBride Jr. 505 Sansome St., Suite 900 San Francisco, CA 94111 tmacbride@goodinmacbride.com

Ron Green: rgreen2275@charter.net

Ann Watson:

watconsult@sbcglobal.net

Larry Versaw

Larryversaw@gmail.com

Larryversaw@gmail.com

Nipomo Community Services Dist. P. O. Box 326 Nipomo, CA 93444 Mike@shipseyandseitz.com miglesias@ncsd.ca.gov

County Clerk County of San Luis Obispo 1055 Monterey Street - #D-120 San Luis Obispo, CA 93408

City Clerk & City Attorney
City of Santa Maria
110 East Cook Street
Santa Maria, CA 93454
rgarietz@ci.santa-maria.ca.us
psinco@cityofsantamaria.org — City Interim Attorney

LAFCO 1042 Pacific Street, Suite A San Luis Obispo, CA 93401 dbloyd@slolafco.com

Cypress Ridge Owner's Association Attn: President 1400 Madonna Road San Luis Obispo, CA 93405 Cory.Bauer@managementtrust.com

Robert Miller, Wallace Gp Nipomo Mesa Management Area 612 Clarion Court San Luis Obispo, CA 93401

John Seitz, Attorney, NCSD jon@shipseyandseitz.com

Jose Guzman Jr.
JEGuzmanJr@gmail.com

Megan Somogyi

Goodin, MacBride, Squeri & Day, LLP 505 Sansome Street, Suite 900 San Francisco, CA 94111 MSomogy@goodinmacbride.com

County of Ventura 800 S. Victoria Street Ventura, CA 93009

GOLDEN STATE WATER COMPANY

SERVICE LIST

SIMI VALLEY DISTRICT

Calleguas Municipal Water District 2100 Olsen Road Thousand Oaks, CA 91362 staylor@calleguas.com

Clerk of the Board of Supervisors Hall of Administration, 4th Floor 800 South Victoria Avenue Ventura, CA 93009-1920 rosa.gonzalez@ventura.org

Megan Somogyi

Goodin, MacBride, Squeri & Day, LLP 505 Sansome Street, Suite 900 San Francisco, CA 94111

MSomogy@goodinmacbride.com

Mike Sedell, City Manager City of Simi Valley 2929 Tapo Canyon Road Simi Valley, CA 93065

City Clerk & City Attorney City of Simi Valley 2929 Tapo Canyon Road Simi Valley, CA 93065