PUBLIC UTILITIES COMMISSION 505 VAN NESS AVENUE SAN FRANCISCO, CA 94102-3298



July 29, 2021

Ronald K. Moore Senior Regulatory Analyst Golden State Water Company 630 East Foothill Blvd. San Dimas, CA 91773

Dear Mr. Moore,

The Commission has approved Golden State Water Company's Advice Letter No. 1858, filed on June 15, 2021, regarding authorization to Update Apple Valley North, Lucerne Valley & Barstow Area Maps for the Apple Valley and Barstow Districts.

Enclosed are copies of the following revised tariff sheets, effective July 15, 2021, for the utility's files:

P.U.C.	
Sheet No.	Title of Sheet
8961-W	Apple Valley Service Area
	Apple Valley North System Map
8962-W	Apple Valley Service Area
	Lucerne Valley System Map
8963-W	Barstow Service Area
	Barstow System Map
8964-W	Table of Contents
	Page 1

Please contact Jeremy Ho at JRY@cpuc.ca.gov or 415-703-1905, if you have any questions.

Thank you,

/s/ROBIN BRYANT Robin Bryant Water Division

Enclosures

# CALIFORNIA PUBLIC UTILITIES COMMISSION DIVISION OF WATER AND AUDITS

## **Advice Letter Cover Sheet**

Utility Name:	GOLDEN STATE WATER COMPANY	Date Mailed to Service List:	6/15/2021
District:	APPLE VALLEY & BARSTOW		
CPUC Utility #:	133 W	Protest Deadline (20th Day):	7/5/2021
Advice Letter #:	1858-W	Review Deadline (30th Day):	7/15/2021
Tier	$\boxtimes 1$ $\square$ $\square 3$ $\square$ Compliance	<b>Requested Effective Date:</b>	7/15/2021
Authorization		Rate Impact:	<b>\$</b> 0
Description:	Update Apple Valley North, Lucerne Valley & Barstow Area Maps	Rate Impact.	0%

The protest or response deadline for this advice letter is 20 days from the date that this advice letter was mailed to the service list. Please see the "Response or Protest" section in the advice letter for more information.

Utility Contact:	Gladys Estrada	<b>Utility Contact:</b>	Jon Pierotti
Phone:	(909) 394-3600 x 527	Phone:	(909) 394-3600 x 656
Email:	grosendo@gswater.com	Email:	Jon.Pierotti@gswater.com
DWA Contact: Phone:	Tariff Unit (415) 703-1133		

Email: <u>Water.Division@cpuc.ca.gov</u>

DWA USE ONLY				
DATE	<u>STAFF</u>		<u>cc</u>	<u>DMMENTS</u>
		-		
		-		
		-		
		-		
[] APPROVED		[] WITHDR	AWN	[ ] REJECTED
Signature:		Comme	ents:	
Date: _				



June 15, 2021

## Advice Letter No. 1858-W

(U 133 W)

## TO THE PUBLIC UTILITIES COMMISSION OF THE STATE OF CALIFORNIA

Golden State Water Company (GSWC) hereby transmits the following tariff sheets applicable to its Apple Valley and Barstow Customer Service Areas (CSA):

<u>CPUC Sheet No</u> Revised No. 8961-W*	<u>Title of Sheet</u> Apple Valley Service Area Apple Valley North System Map	<b>Canceling</b> <u>CPUC Sheet No.</u> Revised No. 5802-W
Revised No. 8962-W*	Apple Valley Service Area Lucerne Valley System Map	Revised No. 5805-W
Revised No. 8963-W	Barstow Service Area Barstow System Map	Revised No. 5560-W
Revised No. 8964-W	Table of Contents Page 1	Revised No. 8960-W

## Purpose

The purpose of this filing is to update the Apple Valley North, Lucerne Valley and Barstow system area maps to bring into conformance with the actual territory served by GSWC.

## <u>Request</u>

GSWC is requesting to update its current Apple Valley North, Lucerne Valley and Barstow system maps on file with the California Public Utilities Commission's Water Division to reflect the actual areas served. The maps were last updated in March 2009 and May 2010, respectively.

GSWC completed its GIS conversion process for the Apple Valley North, Lucerne Valley and Barstow system maps, which allowed for the double-checking of parcels around the service area boundaries. The update to the maps reflects the actual areas served. In Advice Letter 1858-W

addition, the layout of the maps have been updated to show the boundaries of the current service areas, and the locations of the service areas in relation to nearby highways.

The Apple Valley North system map update includes a parcel on Valley Crest Terrance for GSWC's plant site and storage facility that was not in alignment with the boundaries of the service area in the previous map filing.

The Barstow system map update includes parcels that were not in alignment with the boundaries of the service area in the previous map filing.

The Lucerne Valley system map update includes the Kendall Road easement pipeline and removes the pipeline along Agate Road that is out of service and has been abandoned, these updates were not included in the previous map filing.

The filing of these maps will not increase any rate or charge, cause the withdrawal of service nor conflict with other schedules or rules.

## **Tier Designation**

This advice letter is submitted with a Tier 1 designation. GSWC is requesting that this filing become effective on July 15, 2021.

## **Response or Protest**

Anyone may submit a response or protest for this AL. When submitting a response or protest, **please include the utility name and advice letter number in the subject line**.

A **response** supports the filing and may contain information that proves useful to the Commission in evaluating the Advice Letter (AL). A **protest** objects to the AL in whole or in part and must set forth the specific grounds on which it is based. These grounds are:

- 1. The utility did not properly serve or give notice of the AL;
- 2. The relief requested in the AL would violate statute or Commission order, or is not authorized by statute or Commission order on which the utility relies;
- 3. The analysis, calculations, or data in the AL contain material error or omissions;
- 4. The relief requested in the AL is pending before the Commission in a formal proceeding; or
- 5. The relief requested in the AL requires consideration in a formal hearing, or is otherwise inappropriate for the AL process; or
- 6. The relief requested in the AL is unjust, unreasonable, or discriminatory, provided that such a protest may not be made where it would require re-litigating a prior order of the Commission.

A protest may not rely on policy objections to an AL where the relief requested in the AL follows rules or directions established by statute or Commission order applicable to the utility. A protest shall provide citations or proofs where available to allow staff to properly consider the protest.

Water Division (WD) must receive a response or protest via email (<u>or</u> postal mail) within 20 days of the date the AL is filed. When submitting a response or protest, **please include the utility name and advice letter number in the subject line.** 

The addresses for submitting a response or protest are:

Email Address:	Mailing Address:
Water.Division@cpuc.ca.gov	CA Public Utilities Commission
	Division of Water and Audits
	505 Van Ness Avenue
	San Francisco, CA 94102

On the same day the response or protest is submitted to WD, the respondent or protestant shall send a copy of the protest to Golden State Water Company at:

Email Address:	Mailing Address:
<u>regulatoryaffairs@gswater.com</u>	Golden State Water Company
	Attn: Gladys Estrada
	630 East Foothill Blvd.
	San Dimas, CA 91773

Cities and counties that need Board of Supervisors or Board of Commissioners approval to protest should inform WD, within the 20-day protest period, so that a late filed protest can be entertained. The informing document should include an estimate of the date the proposed protest might be voted on.

## **Replies**

The utility shall reply to each protest and may reply to any response. Any reply must be received by WD within five business days after the end of the protest period, and shall be served on the same day on each person who filed the protest or response to the AL.

The actions requested in this advice letter are not now the subject of any formal filings with the California Public Utilities Commission, including a formal complaint, nor action in any court of law.

Cities and counties that need Board of Supervisors or Board of Commissioners approval to protest should inform the Water Division, within the 20-day protest period, so that a late

Advice Letter 1858-W

-4-

filed protest can be entertained. The informing document should include an estimate of the date the proposed protest might be voted on.

No individuals or utilities have requested notification of filing of tariffs. Distribution of this advice letter is being made to the attached service list in accordance with General Order No. 96-B.

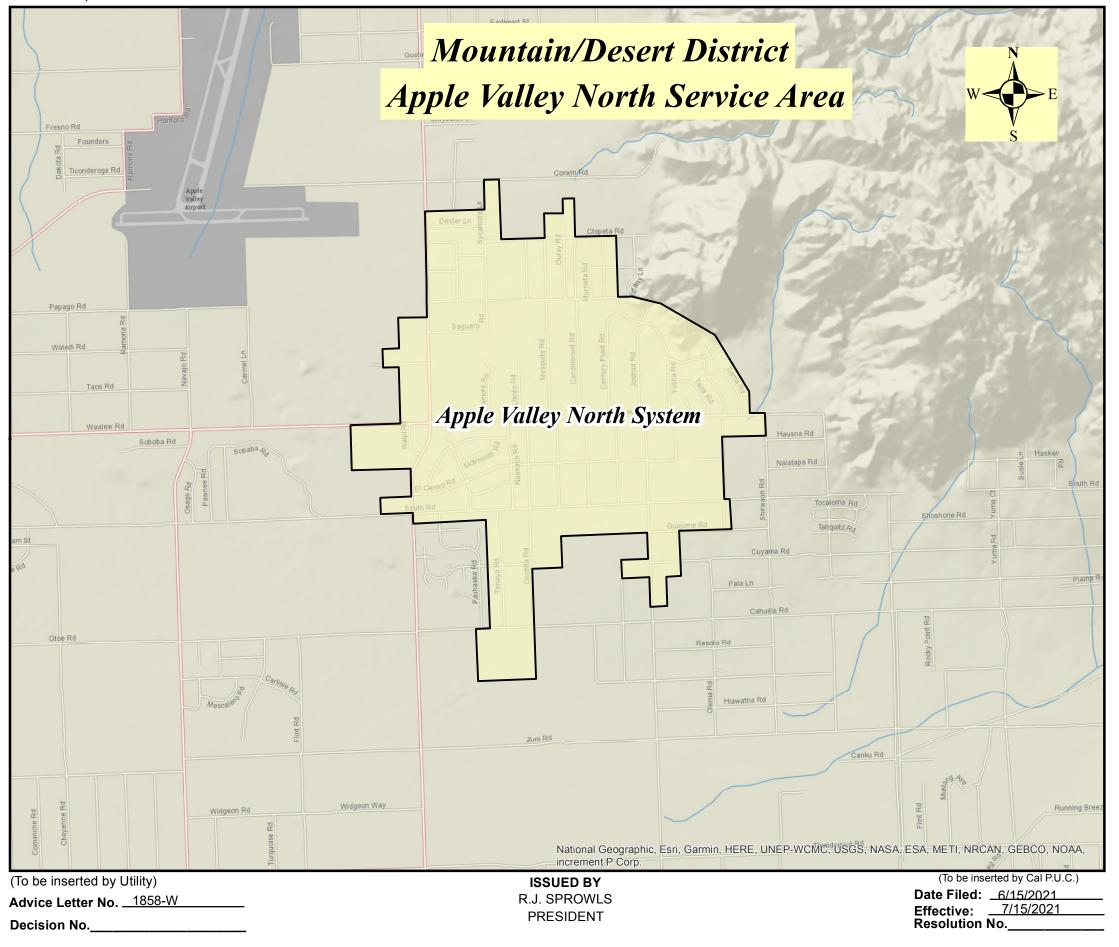
Sincerely,

<u>/s/ Gladys Estrada</u> Gladys Estrada Regulatory Analyst

c: Jim Boothe, CPUC – Water Division Victor Chan Ma, CPUC- CalPA Richard Rauschmeier, CPUC- CalPA Jeremy Ho, CPUC- Cal PA

### GOLDEN STATE WATER COMPANY (U 133 W) 630 EAST FOOTHILL BOULEVARD SAN DIMAS, CALIFORNIA 91773

Cancelling Revised Cal. P.U.C. Sheet No. \_\_\_\_\_\_





SHOWING TERRITORY WITHIN WHICH DULY ESTABLISHED AND REGULARLY FILLED TARIFF SCHEDULES APPLICABLE TO WATER SERVICE ARE IN EFFECT

"This map is only an approximate graphical representation of the service area. The underlying referenced GIS shape file shall be considered by the CPUC or any other public body as the final or conclusive determination or establishment of the dedicated area of service, or any portion thereof."



Indicates Existing Service Area



Indicates Service Area Added by the Filing of this Map



Indicates Service Area Being Removed by the Filing of this Map



Golden State Water Company A Subsidiary of American States Water Company

### GOLDEN STATE WATER COMPANY (U 133 W) 630 EAST FOOTHILL BOULEVARD SAN DIMAS, CALIFORNIA 91773

Stanley St

Kuka Rd

orizon St

Pawnee S

Bourbon Rd

Amber Rd

Buenos Aires Rd

Clark Rd

Planetary Ave

Norning Side St

Sherwood St

Revised Cal. P.U.C. Sheet No. 8962-W\*

Cancelling Revised Cal. P.U.C. Sheet No. \_\_\_\_\_\_\_

Mountain/Desert District

Apple Valley Service Area

Foothill Rd

Mountain View Rd. California Vicinity Map Santa Rosa Rd Agate Rd SHOWING TERRITORY WITHIN WHICH DULY ESTABLISHED AND REGULARLY FILLED TARIFF SCHEDULES APPLICABLE TO WATER SERVICE ARE IN EFFECT "This map is only an approximate graphical representation Azurite Rd of the service area. The underlying referenced GIS shape file shall be considered by the CPUC or any other public body as the final or conclusive determination or Lucerne Valley System establishment of the dedicated area of service, or any portion thereof." Carnelion Rd Indicates Existing Service Area Emerald Way Indicates Service Area Added by the Filing of this Map Indicates Service Area Being Removed by the Filing of this Map **Golden State** Water Company National Geographic, Esri, Garmin, HERE, UNEP-WCMC, USGS, NASA, ESA, METI, NRCAN, GEBCO, NOAA, increment P Corp. A Subsidiary of American States Water Company (To be inserted by Cal P.U.C.) **ISSUED BY** 6/15/2021 Date Filed: **R.J. SPROWLS** 7/15/2021 Effective: PRESIDENT **Resolution No.** 

(To be inserted by Utility) Advice Letter No. 1858-W Decision No.







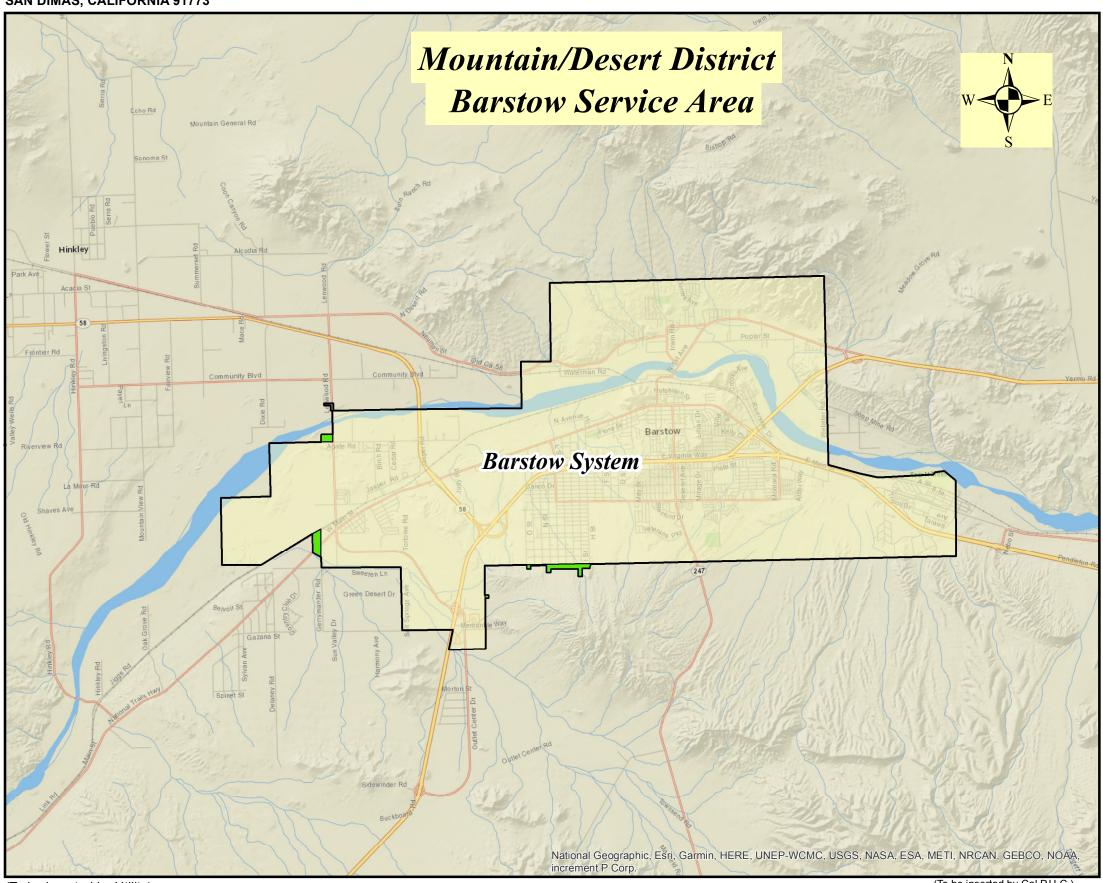




# GOLDEN STATE WATER COMPANY (U 133 W) 630 EAST FOOTHILL BOULEVARD SAN DIMAS, CALIFORNIA 91773

# Revised Cal. P.U.C. Sheet No. 8963-W

Cancelling Revised Cal. P.U.C. Sheet No. \_\_\_\_5560-W



(To be inserted by Utility) Advice Letter No. 1858-W Decision No.

**ISSUED BY R.J. SPROWLS** PRESIDENT

(To be inserted by Cal P.U.C.)		
Date Filed:	6/15/2021	
Effective:	7/15/2021	
<b>Resolution</b>	No.	



SHOWING TERRITORY WITHIN WHICH DULY ESTABLISHED AND REGULARLY FILLED TARIFF SCHEDULES APPLICABLE TO WATER SERVICE ARE IN EFFECT

"This map is only an approximate graphical representation of the service area. The underlying referenced GIS shape file shall be considered by the CPUC or any other public body as the final or conclusive determination or establishment of the dedicated area of service, or any portion thereof."



Indicates Existing Service Area



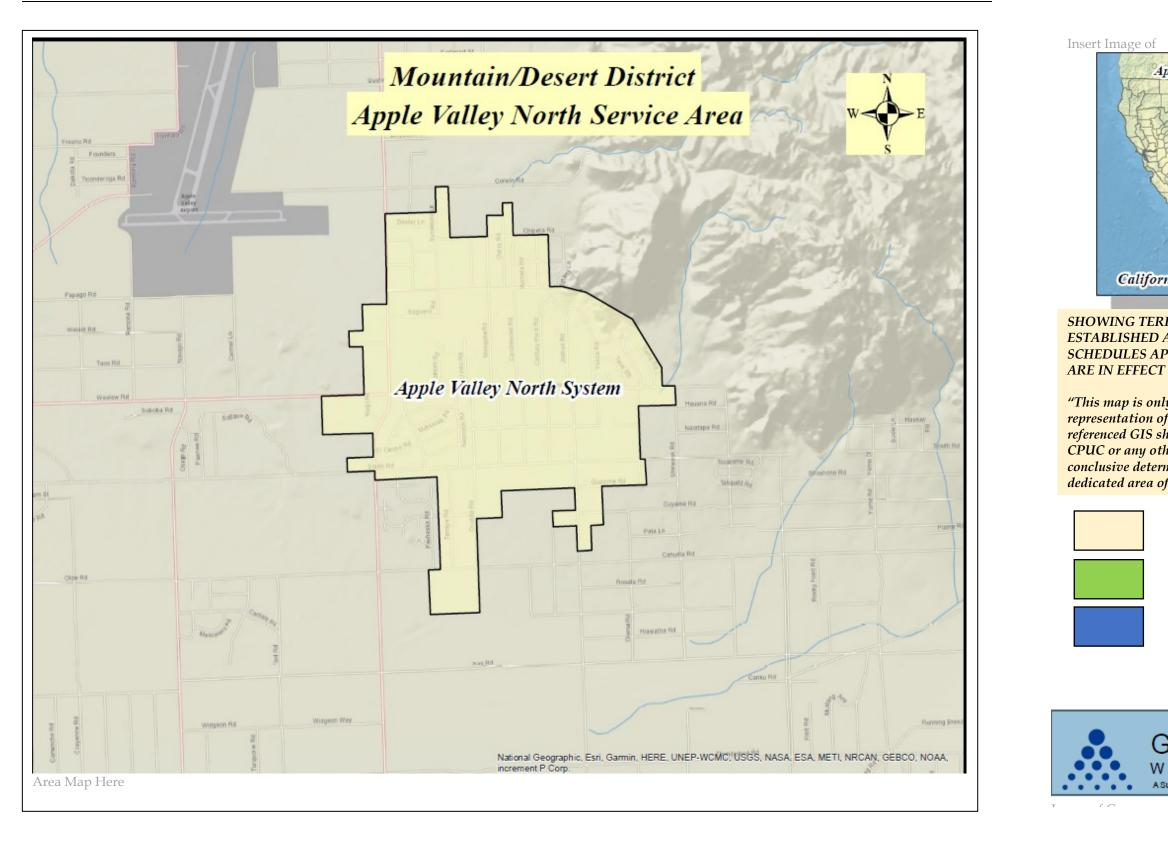
Indicates Service Area Added by the Filing of this Map



Indicates Service Area Being Removed by the Filing of this Map



**Golden State** Water Company A Subsidiary of American States Water Company GOLDEN STATE WATER COMPANY (U 133 W) 630 E. FOOTHILL BLVD. - P.O. BOX 9016 SAN DIMAS, CALIFORNIA 91773-9016



(To be inserted by Utility) Advice Letter No.

1858-W Decision No.

Issued By R. J. Sprowls President

(To be inserted by P.U.C.) Date Filed June 15, 2021 Effective July 15, 2021 Resolution No.



SHOWING TERRITORY WITHIN WHICH DULY ESTABLISHED AND REGULARLY FILLED TARIFF SCHEDULES APPLICABLE TO WATER SERVICE

"This map is only an approximate graphical representation of the service area. The underlying referenced GIS shape file shall be considered by the CPUC or any other public body as the final or conclusive determination or establishment of the dedicated area of service, or any portion thereof."



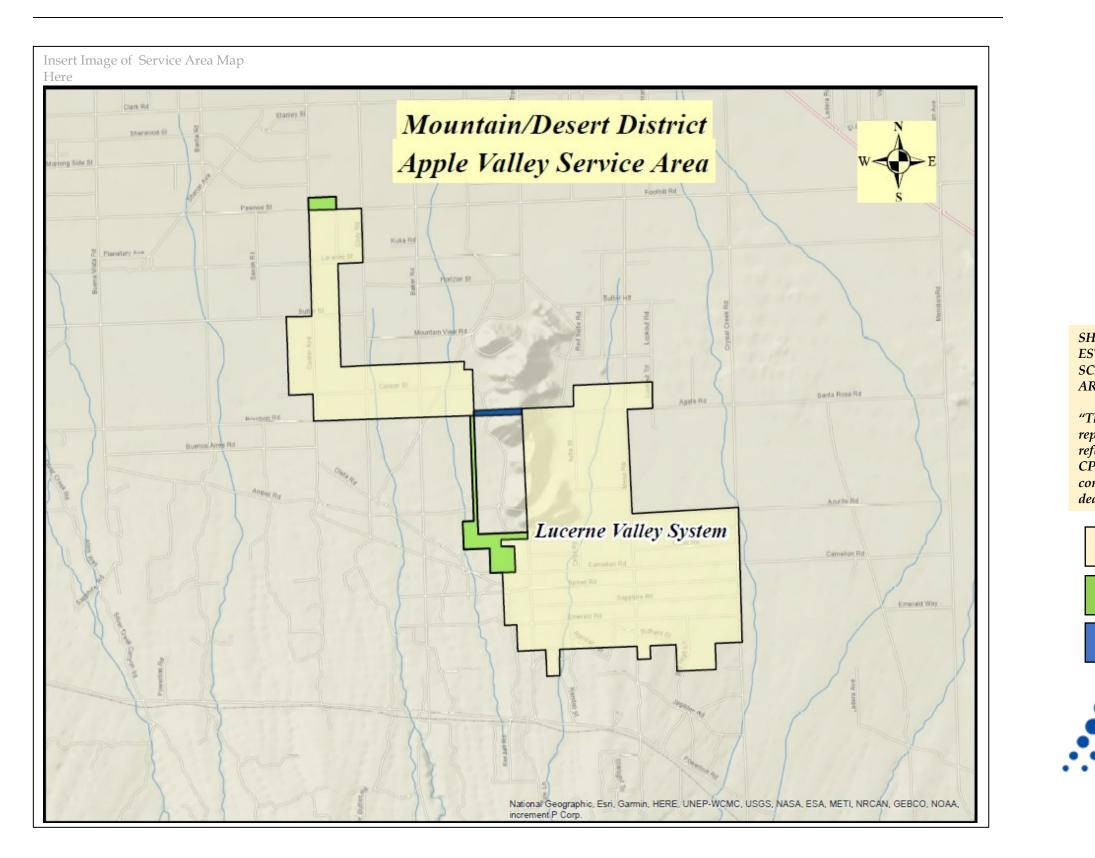
Indicates Existing Service Area

Indicates Service Area Added by the Filing of this Map

Indicates Service Area Being Removed by the Filing of this Map



### GOLDEN STATE WATER COMPANY (U 133 W) 630 E. FOOTHILL BLVD. – P.O. BOX 9016 SAN DIMAS, CALIFORNIA 91773-9016



(To be inserted by Utility) Advice Letter No. 1858-W Decision No. Issued By **R. J. Sprowls President** 

	(To be inserted by P.U.C.)
Date Filed	June 15, 2021
Effective	July 15, 2021
Resolution No.	



SHOWING TERRITORY WITHIN WHICH DULY ESTABLISHED AND REGULARLY FILLED TARIFF SCHEDULES APPLICABLE TO WATER SERVICE ARE IN EFFECT

"This map is only an approximate graphical representation of the service area. The underlying referenced GIS shape file shall be considered by the CPUC or any other public body as the final or conclusive determination or establishment of the dedicated area of service, or any portion thereof."

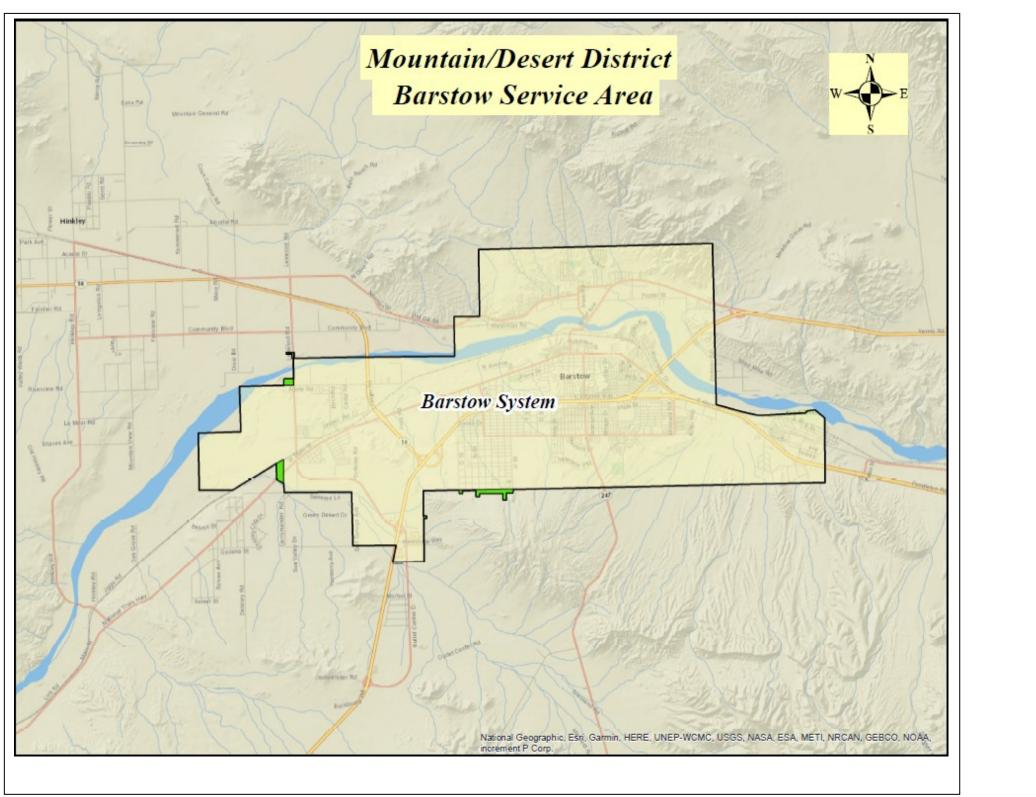


Indicates Existing Service Area

Indicates Service Area Added by the Filing of this Map

Indicates Service Area Being Removed by the Filing of this Map





Insert Image of





(To be inserted by Utility) Advice Letter No. 1858-W Decision No.

Issued By R. J. Sprowls President

	(To be inserted by P.U.C.)
Date Filed	June 15, 2021
Effective	July 15, 2021
Resolution No.	



SHOWING TERRITORY WITHIN WHICH DULY ESTABLISHED AND REGULARLY FILLED TARIFF SCHEDULES APPLICABLE TO WATER SERVICE ARE IN EFFECT

"This map is only an approximate graphical representation of the service area. The underlying referenced GIS shape file shall be considered by the CPUC or any other public body as the final or conclusive determination or establishment of the dedicated area of service, or any portion thereof."

Indicates Existing Service Area

Indicates Service Area Added by the Filing of this Map

Indicates Service Area Being Removed by the Filing of this Map



630 E. FOOTHILL BLVD. – P.O. BOX 9016 SAN DIMAS, CALIFORNIA 91773-9016

Page 1 Table of Contents The following tariff sheets contain all effective rates and rules affecting rates and service of the utility, together with information relating thereto: Subject Matter of Sheet Sheet No. Title Page 4905-W Table of Contents 8964-W, 8940-W, 8959-W, 8885-W (T) Preliminary Statements: 8370-W, 7005-W, 3140-W, 3141-W, 3142-W, 6940-W, 5096-W, 6477-W, 6478-W, 6479-W, 7075-W, 7076-W, 5607-W, 5848-W, 5937-W, 6101-W, 8685-W, 8686-w, 6123-W, 6225-W, 6559-W, 6652-W, 6858-W, 6938-W, 7368-W, 7441-W, 7442-W, 7451-W, 7481-W, 7730-W, 8812-W, 7747-W, 7750-W, 7756-W, 7994-W, 8007-W, 8246-W, 8365-W, 8366-W, 8367-W, 8418-W, 8419-W, 8494-W, 8495-W, 8721-W, 8877-W, 8888-W Tariff Area Maps: Arden - Cordova Arden 6837-W Cordova 6838-W 8963-W Barstow (C) Bay 8189-W Calipatria-Niland 6846-W 6839-W Clearlake Claremont 8487-W Desert Morongo Vallev 8223-W, 6427-W Apple Valley North 8961-W (C) Apple Valley South 8221-W Desert View 8222-W Lucerne Valley 8962-W (C) Los Osos Edna Road 8198-W 5253-W Los Osos Metropolitan Artesia 8292-W 7732-W Norwalk Bell-Bell Gardens 6675-W Florence-Graham 8294-W 8295-W Hollydale Culver City 8728-W Southwest 8196-W Willowbrook 6842-W Orange County Bolsa Chica 4381-W Cowan Heights 8251-W Cypress-Los Alamitos-Stanton 8723-W Placentia-Yorba Linda 6844-W San Dimas 8226-W San Gabriel Valley South Arcadia 8285-W South San Gabriel 8005-W Santa Maria Cypress Ridge 8254-W Lake Marie 8840-W Orcutt 8841-W Sisquoc 8842-W Tanglewood 8638-W Nipomo 8637-W Simi Valley 8731-W Wrightwood 6428-W

(To be inserted by utility) Advice Letter No. <u>1858-W</u> Decision No. \_\_\_\_\_ Issued By **R. J. Sprowls President**  (To be inserted by P.U.C.) Date Filed June 15, 2021 Effective July 15, 2021 Resolution No.

### **GOLDEN STATE WATER COMPANY**

### **DISTRIBUTION LIST**

### BARSTOW DISTRICT

Yermo Water Company P. O. Box 910 Yermo, CA 92398 (760) 947-5655

Russ Cahall Care of Santiago Desertview Estates 2494 East Main Street Barstow, CA 92311

County Counsel County of San Bernardino 385 N. Arrowhead Ave., 2ND Floor San Bernardino, CA 92415-0140

City Attorney City of Barstow 222 East Mountain View St. Barstow, CA 92311

Southwest Division (Code 0214) Naval Facilities Engineering Command 1220 Pacific Highway San Diego, CA 92132-5190

Megan Somogyi Goodin, MacBride, Squeri & Day, LLP 505 Sansome Street, Suite 900 San Francisco, CA 94111 <u>MSomogy@goodinmacbride.com</u> Daggett Community Service P. O. Box 308 Daggett, CA 92327 (619) 254-2415

Barlen Mutual Water P.O. Box 77 Barstow, CA 92311 (619) 253-2390 Barlenwater@hotmail.com

City Clerk City of Barstow 222 E. Mountain View St., Suite A Barstow, CA 92311

Southwest Division (Code 163) Naval Facilities Engineering Command 1220 Pacific Highway San Diego, CA 92132-5190

Fred G. Yanney Yanney Law Office 17409 Marquardt Ave., Unit C-4 Cerritos, CA 90703 FredYanney@gmail.com

Liberty Utilities (California) 9750 Washburn Road Downey, CA 90241 AdviceLetterService@LibertyUtilities.com

### **GOLDEN STATE WATER COMPANY**

### DESERT DISTRICT SERVICE LIST

Apple Valley Ranchos Water Co. 21760 Ottawa Road P.O. Box 7005 Apple Valley, CA 92308 <u>scott@avrwater.com</u>

Director of Public Services Town of Apple Valley 14955 Dale Evans Parkway Apple Valley, CA 92307

CA Dept. of Forestry 6105 N. Airway Road Redding, CA 96002

County Clerk County of San Bernardino 351 N. Arrowhead Ave., 5th Floor San Bernardino, CA 92415-0240

County of San Bernardino Water & Sanitation Area P. O. Box 5004 Victorville, CA 92393-5004 ssamaras@sdd.sbcounty.gov

Desert View County Agencies P.O. Box Drawer 3407 Landers, CA 92285

Hi-Desert Water District 55439 – 29 Palms Highway P O Box 1210 Yucca Valley, CA 92884

LAFCO Kathleen Rollings-McDonald 175 West 5th St. 2nd Floor San Bernardino, CA 92415-0450 Apple Valley County Water District P.O. Box 429 Apple Valley, CA 92307 (619) 240-7500

CA Dept. Forestry HDQ. 3800 Sierra Way San Bernardino, CA 92405

County Clerk County of San Bernardino 222 West Hospitality Lane San Bernardino, CA 92415-0022

County Counsel County of San Bernardino 385 N. Arrowhead Ave., 2<sup>nd</sup> Floor San Bernardino, CA 92415-0140

County Water P.O. Box 5001 Victorville, CA 92393-5001

City of Hesperia Water Department 9700 Seventh Avenue Hesperia, CA 92345 jwyman@cityofhesperia.us

Juniper Riviera CWD P. O. Box 386 Apple Valley, CA 92307 <u>ircwd@basicisp.net</u>

Local Agency Formation Commission 215 North D Street – Suite 204 San Bernardino, CA 92415-0490 <u>Iafco@lafco.sbcounty.gov</u>

### **GOLDEN STATE WATER COMPANY**

## DESERT DISTRICT SERVICE LIST

Mariana Ranchos 9600 Manzanita Street Apple Valley, CA 92308 marianaCWD@mrcwd.org

Navajo Mutual Water Company P. O. Box 392 Apple Valley, CA 92307-392 <u>GMNMWC@GMAIL.COM</u>

Rancheritos Water Co. P.O. Box 348 Apple Valley, CA 92307 (619) 247-3730 RMWC1954@GMAIL.COM

Twentynine Palms Water Dist. 72401 Hatch Road - (P.O. Box 1735) Twentynine Palms, CA 92277 (619) 367-7546 <u>Rkolisz@29palmswater.org</u>

Fred G. Yanney Yanney Law Office 17409 Marquardt Ave., Unit C-4 Cerritos, CA 90703 FredYanney@gmail.com

Liberty Utilities (California) 9750 Washburn Road Downey, CA 90241 <u>AdviceLetterService@LibertyUtilities.com</u> Morongo Valley Comm Service District Box 46 Morongo Valley, CA 92256

Liberty Utilities 9750 Washburn Road Downey, CA 90241 Diana.Lemoli@LibertyUtilities.com

Spring Valley Lake 11954-B Hesperia Road Hesperia, CA 92345

Victor Valley Water District 17185 Yuma Street Victorville, CA 92392

### Megan Somogyi

Goodin, MacBride, Squeri & Day, LLP 505 Sansome Street, Suite 900 San Francisco, CA 94111 MSomogy@goodinmacbride.com